

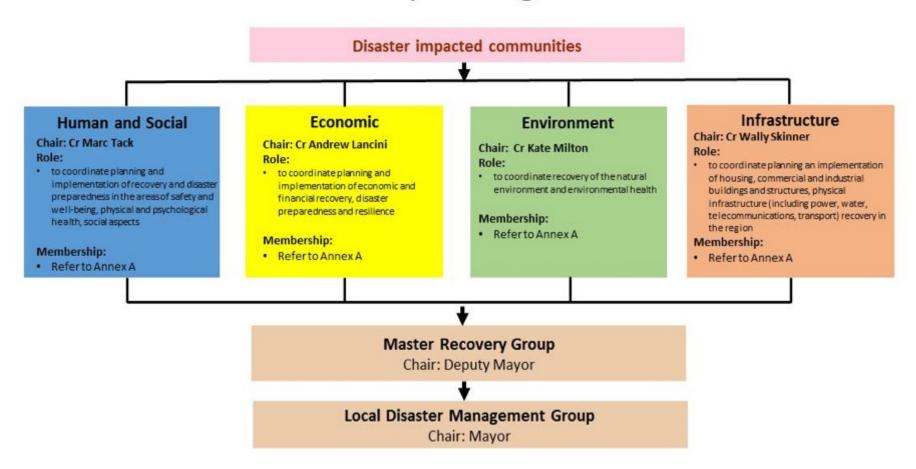
Community Recovery Forum

Presenter: Cr Mary Brown



Overview of Recovery Structure

Recovery arrangements




HINCHINBROOK.OLD.GOV.AU

Recovery Plan

 The Recovery Plan aims to provide the structure for a locally-led recovery approach that will assist disasterimpacted members of the community to recover quickly, effectively and remain sustainable.

It also aims to incorporate development strategies within this recovery to enhance the resilience of all sectors of the community for subsequent disaster events.

The Recovery Plan is available on the Hinchinbrook Shire Council website, *Flood Recovery* page.



Plan on a page

Hinchinbrook Shire Council Local Recovery Plan

To shape a positive future for the Hindrindrock community by understanding community needs and wants, building on our inherent strengths, recognising and maximising opportunities and facing our challenges head on.

Established - 9 March 2016 (during first flood event and continued to operate during second flood event which occurred in late March 2016). stabilised — In March 2016 (palmy first food event and outlinese to operate earning second roots event whos occurred in use March 2018).

The sale graphs, Annual and Goods in Goronno! (Elivolanne): In state source, and the sale of the sale graphs, Annual and Goods in Goronno! (Elivolanne): In state source, and the sale of the sale graphs, and the sale of the sale graphs, and the sale of the sale of

- To be a responsive Local Government, which includes:
- · listening, understanding and then acting in the best interests of the community
- working opliaboratively with others to add value to the wider community agends
- saluing our past, deletrating our successes and learning from our experiences.
 embracing our future, its opportunities and challenges.
 To be a responsible Local Government, which includes:
- delivering strong, meaningful leadership in and for our community
 influencing the State and Federal agencies
- being good managers of community assets.
 demonstrating good governance, facai responsibility, and thoughtful consideration.

- Be a Welcoming and Inclusive Community
- Be a Place of Growing Opportunity Be a Learning and Creative Community
- Undertake a strategic approach for a Sustainable
- Have Developed Constructive and Inclusive Partnerships









- Relatively small number of households inundated, however, the impact on those
- individuals and families has been very traumatic.
- 201 properties were assessed with moderate damage and above. Of the 261 properties, 17 were assessed as severe and 1 property (house bod) was destroyed. All education facilities across the safer crossed, All early christmood education and care services within Ingham were crossed, including forme based dhild care providers.

- Longer laters psychoscolar impacts to community will be monitored.

 Access to Inglam Hospital interrupted by flood water transport assistance provided by Society services and aviation assests enabled operational continuity. Inglam town split in two due to Paim Creek flooding north and south isolated, additional
- Emergency personnel required to be positioned on both sides.
 Significant percentage of community members laciated for 6 days over both events.
- Approximately 6 households required temporary accommodation
- Approximately 75% of cane farm and other agriculture land inundated.
- Assessment of care crop production and other agriculture losses continues. Tourism businesses reporting very high percentage lost bookings. Approximately 90% all businesses negatively impacted by inundation dignificant loss of momentum in business attraction and confidence –
- businesses identifying consideration of closing down. Businesses reporting up to 8 days and estimated \$1.5M lost trade due to both

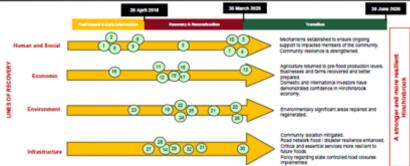
- Soil erosion and loss of farm land on river banks to date 20 properties reported very
- significant each outs and land slips.

 Sediment build up in the Heroen Rover continuing to cause increased fooding impacts particularly in the Lover interest communities and agricultural areas.

 Debts build up in streams and rivers expectating fooding in surrounding properties. 261.5 tonnes of green and hard waste generated.

- Bruce Highway closed north ingham to Cardwell and Ingham South to Townsville for several days over each flood event contributing significantly to increased negative economic impact to business community.
- Rull services ceased between Townsville and Carms.
 Wilmar Sugar Mill care rail and bridge network significantly impacted over \$1M. repair cost.
- Numerous local roads closed for extended periods of time until deared of debris. Roads damaged by floodwaters, impacting on community connectivity. Walaman Falls Road (major lourism attraction) - land slip closing road for 10 days.

- Fraudrich mass house programment ausstablich mass mit des gestellt aus der Vertragen
 Mehl aufges Laube der gegen bei hanne pfenne and nitzernet connectivity.
 Damage in halfate krees.
 Numerous loosity bened private roads damaged.
 Gignflorer damage te unsealer haude (\$10-million in estimated damage) inde of
 fraudrich and gesen look down to subject in multiper octations.



Community maket accessments completed impact accessments in community groups - completed (community - signifigaries of in access of completed accessment access the size of accessing completed (community - development accis the size of a section of completed (community - development accis the size of access of a

imperentation and delivery of destination marketing plan to support tourism and local business. Sports held cleaned.

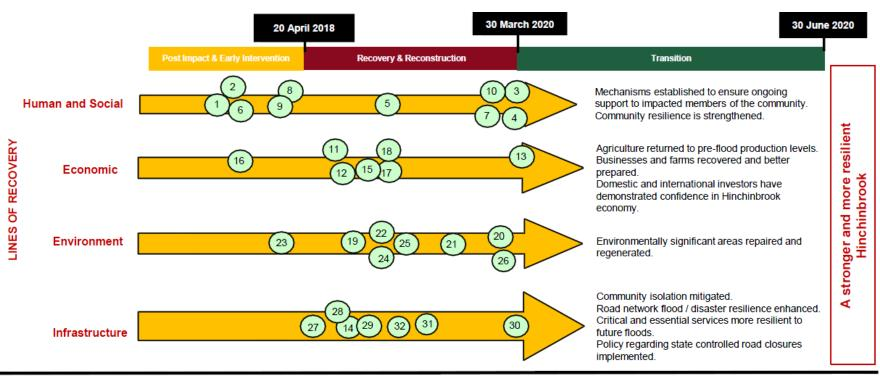
sports needs cleaned. Provision of recovery information to community completed.

information resource on business continuity and preserving for distallines delivered. Coming its association of compression of the compression on a lucient release to pupper selection. Where and system registered installing installines of committees the pupper selection. Materials of desire from form, form standard and their hands. Once and compression was consuppression compress. Find and seat in compression of pupper in pacts.

repair resource regions. Review flood immunity of Haliflas Inues. Listiny for construction of bridge to maintain connectivity between north and south Ingham completed

HINCHINBROOK.OLD.GOV.AU

Lines of Recovery



- Community impact assessments completed.
- Impact assessments to community groups completed.
- Community engagement in recovery completed.
- Community development activities related to recovery completed.
 - Nursing care (home based) and residential care resources identified.
 - Ingham temporary accommodation completed.
- Offers of assistance coordinated.
- Implementation and delivery of destination marketing plan to support tourism and local business.
- OBJECTIVES Sports fields cleaned.
- Provision of recovery information to community completed.
- Business impacts completed.
- Agriculture and aquaculture impacts completed.
- ECOVERY 13. Operation Clean-up program completed.
 - 14. Final repairs to Wallaman Falls completed
 - 15. Resilience Officer appointed and Business Support Plan implemented.
 - Chamber of Commerce assisted to conduct business information sessions.
 - Assistance to address future issues for business by potential delayed impacts is sought.

- 18. Information sessions on business continuity and preparing for disasters delivered.
- 19. Damage assessments completed.
- Lobby for State Government regarding flood impediments in Lower Herbert to support HRIT activities. 20.
- 21. Weed and pest management education projects delivered.
- 22. Removal of debris from farms, farm drainage and cane train tracks.
- 23. Access to isolated homesteads re-established.
- 24. Green and demolition waste management completed.
- 25.
- Pest and weed management completed.
- 26. Wildlife conservation program in place.
- 27. Road networks assessed.
- 28. Structural assessments of private dwellings completed.
- 29. Cane farming / Wilmar priorities for road works completed for harvest season.
- 30 Road networks repaired.
- 31. Review flood immunity of Halifax levee.
- Lobby for construction of bridge to maintain connectivity between north and south Ingham completed.

Post Impact and Early Intervention

- Community Recovery Hub Engagement and Recovery
- Reworked the Commonwealth Games Queen's Baton Relay Event to a 'bounce back' street party for the community
- Business Workshops
- Tourism Marketing Campaign



To achieve these objectives the immediate and extensive collaboration with local and State Government agencies was imperative.

Recovery and Reconstruction

 Funding for feasibility study for bridge for community connectivity



Community Resilience Officer

 Funding and appointment of a Business Community Resilience Officer for a 12 month term

With a focus on sustainability this role aligns with the objectives of Council's Recovery Plan and Economic Development Strategy which will be continued through Council's Economic Development Department.

Transition

- Acknowledgement that our district will always be regularly flood impacted
- Community Preparedness and Resilience
 Ageing in Place Strategy and Committee
- Diversification away from reliance on a single industry economy
- Mitigate the impact of every event for the entire community

Questions?



Contact



Cr Mary Brown
Deputy Mayor
Hinchinbrook Shire Council
0409 356 252
mbrown@hinchinbrook.qld.gov.au